ALEXANDER - PACIFIC - ELGIN BIKEWAY

RECOMMENDATION

- Creation of a new 6 kilometre long bike boulevard connecting both Red River College campuses
- Innovative features include:
 - Forced right turn traffic calming
 - Mini-roundabout traffic calming
 - Intersection treatments such as bike boxes
 - New multi-use pathways
- > Important connections include:
 - Both Red River College campuses
 - Downtown to northwest Winnipeg
 - The Exchange District
 - Future Disraeli Freeway rehabilitation

WHY

- Improved safety for cyclists
- Enhanced improvements at most major crossings
- Connects key destinations
- Combines innovation while maximizing use of existing facilities
- Enhances pedestrian environment with multi-use pathways and median crossings
- → Facilitates safe, direct movement into Red River College Notre Dame
- → Significant, long enhancement to the AT network
- → Local amenity for schools, residents, community centres, parks







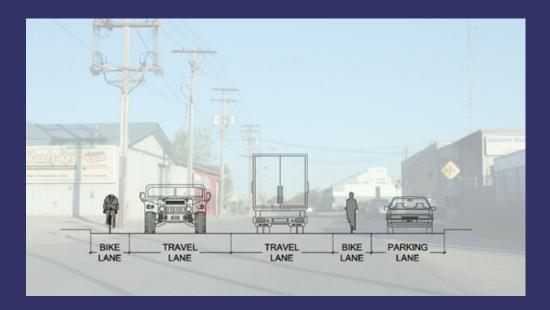




Alexander – Pacific – Elgin Bike Boulevard

WHAT IS A BIKE BOULEVARD?

- A bike boulevard is a shared roadway that has been optimized for bicycle travel.
- Bike boulevards reduce traffic volumes and speeds on streets by discouraging cut-through traffic, while allowing local traffic.
- Bike boulevards also optimize bicycle travel by limiting the number of stops and facilitating crossings of busier intersections.
- Consistent use of similar signage throughout route is key.



PAINT TWO 1.5 METRE BIKE LANES ON PACIFIC BETWEEN MCPHILLIPS AND PUBLIC WORKS YARD

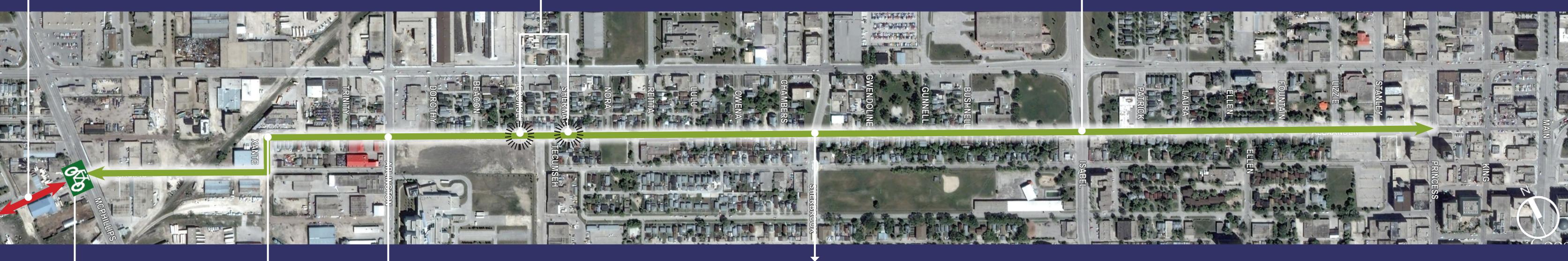
Removal of south parking lane

Re-orient stop signs to give priority to bike boulevard traffic at Sherman, Tecumseh



ALEXANDER AT ISABEL

Create 1.5 metre wide curb cuts through existing median in line with cyclists' movements



Paint bike boxes on Pacific at **McPhillips**


ALEXANDER AT XANTE

- New 4-way stop
- Improve lighting through area



ALEXANDER AT ARLINGTON

Retain existing pedestrian corridor



ALEXANDER AT SHERBROOK

- New forced right turn median with pedestrian and cyclist crossing
 - Bikes can go straight, while vehicles must turn right onto Sherbrook
 - Wide median facilitates easier crossing by cyclists and pedestrians by crossing one lane of traffic at a time









Winnipeg

Alexander – Pacific – Elgin Bike Boulevard McPhillips to Red River College Notre Dame

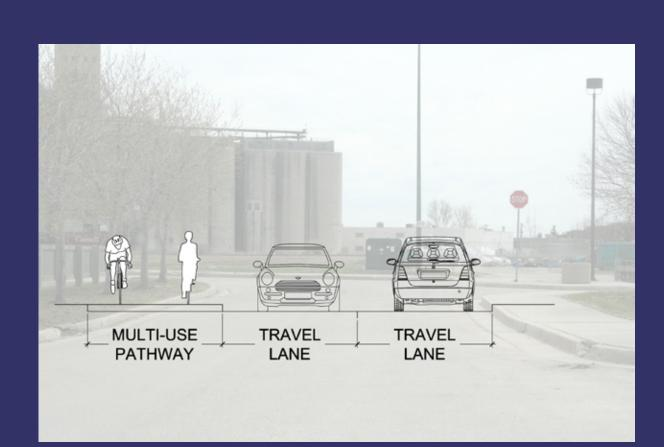
ELGIN AT KEEWATIN

- Retain existing pedestrian corridor
- New forced right turn median with cyclist crossing



Re-orient stop signs to give priority to bike boulevard traffic at Quelch, Cecil

Create 3.0 metre wide multi-use pathway to link Pacific to Winks via **Public Works Yard**






SKINNER AT KING EDWARD

Create 3.0 metre wide multi-use pathway on east side of King Edward between Lismore and Skinner



CONVERT 4-WAY STOPS TO

- William at Oddy
- Bannatyne at Oddy



INSTALL MINI-ROUNDABOUTS

- Alexander at Winks
- Alexander at Worth
- Worth at Elgin
- Elgin at Oddy
- Oddy at Lismore



PAINT BIKE BOXES ON:

- Weston at Alexander
- Skinner eastbound at King Edward







